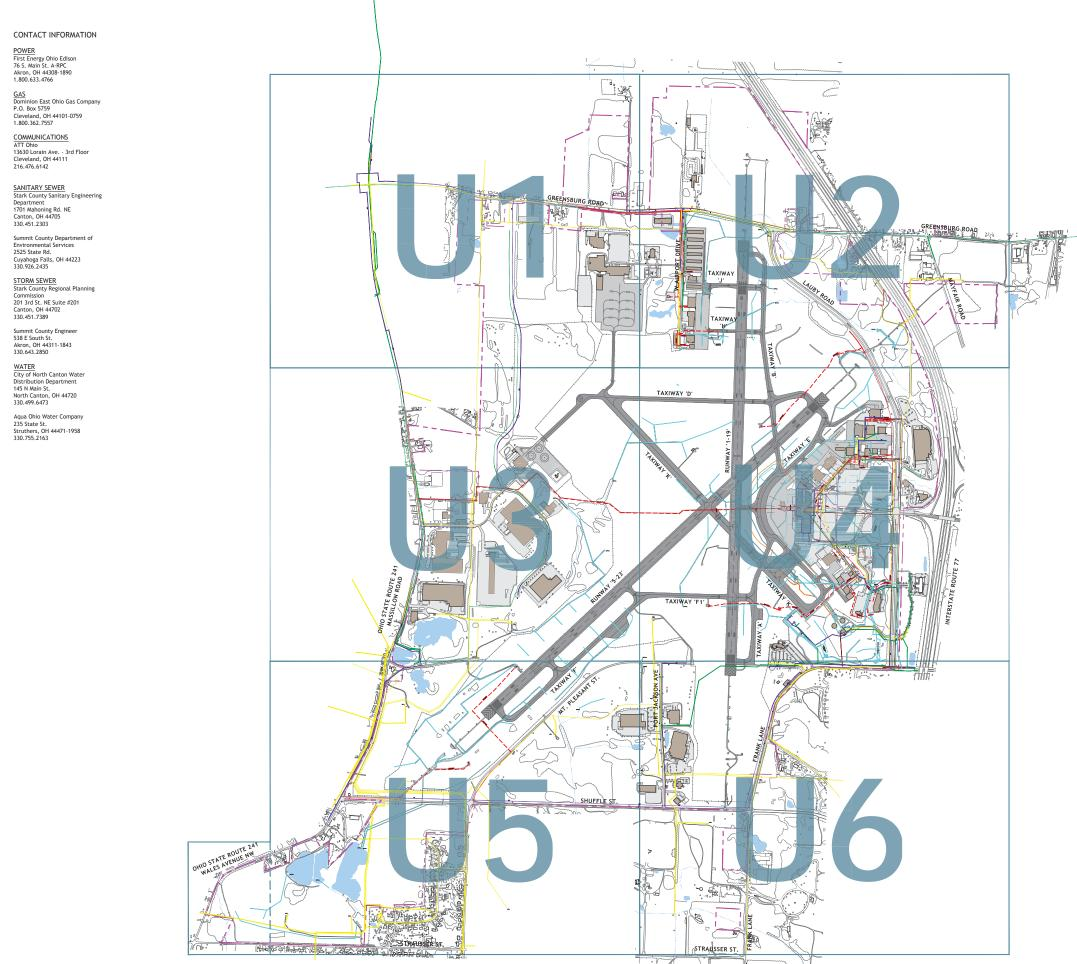
Appendix C Utility Layout Plan Set



K. J. J

W:\Pro August August

File Nam Modified



Akron-Canton Regional Airport 5400 Lauby Road, NW North Canton, OH 44720 1-888-434-2359

Utility Layout Plan



QA/QC by: Jackson Sargent



4080 Lafayette Center Dr. / Suite 210A Chantilly, VA 20151 рн 703.230.0300 // гх 703.230.0299 rwArmstrong.com

Managed by: Kevin Clarke

Date: July 2012 Project Number: 20115100





Legend

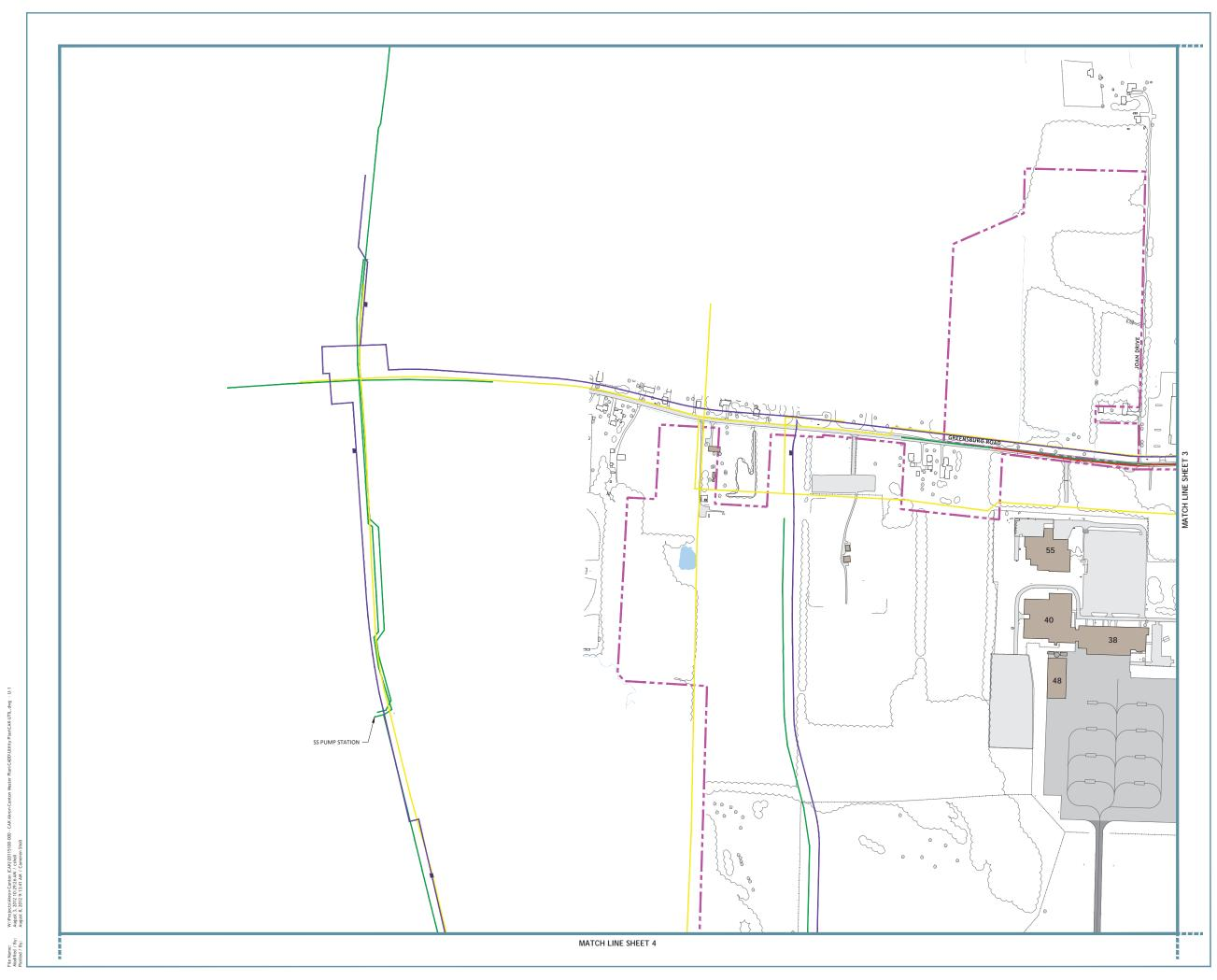
 EXISTING POWER (ABOVE GROUND) Owner: First Energy Ohio Edison EXISTING POWER (UNDER GROUND) Owner: First Energy Ohio Edison
 EXISTING GAS Owner: Dominion Ohio East Gas Company
 EXISTING COMMUNICATIONS (FIBER) Owner: Akron-Canton Airport
 EXISTING COMMUNICATIONS Owner: AT&T
 EXISTING SANITARY SEWER Owner: Stark County / Summit County
 EXISTING STORM SEWER (224" Ø) Owner: Stark County / Summit County
 EXISTING STORM SEWER (<24" Ø) Owner: Stark County / Summit County
 EXISTING WATERLINE Owner: City of North Canton / Aqua Ohio
 EXISTING PROPERTY

- Note
- 1. Utili
- Utility alignment information provided by Environmental Design Group, U.C. 92/2012.
 Base mapping obtained from aerial topographin survey acquired on 93/2012.
 Before any engineering design or construction projects are undertaken, the exact location of existing facilities should be field verified. This exhibit is solely intended to depict the general location of utilities and structures.
 Utility locations and alignments derived from historical data. Not all utility locations and service connections are depicted.



Utility Layout Sheet Index Sheet Number:

1 of 7





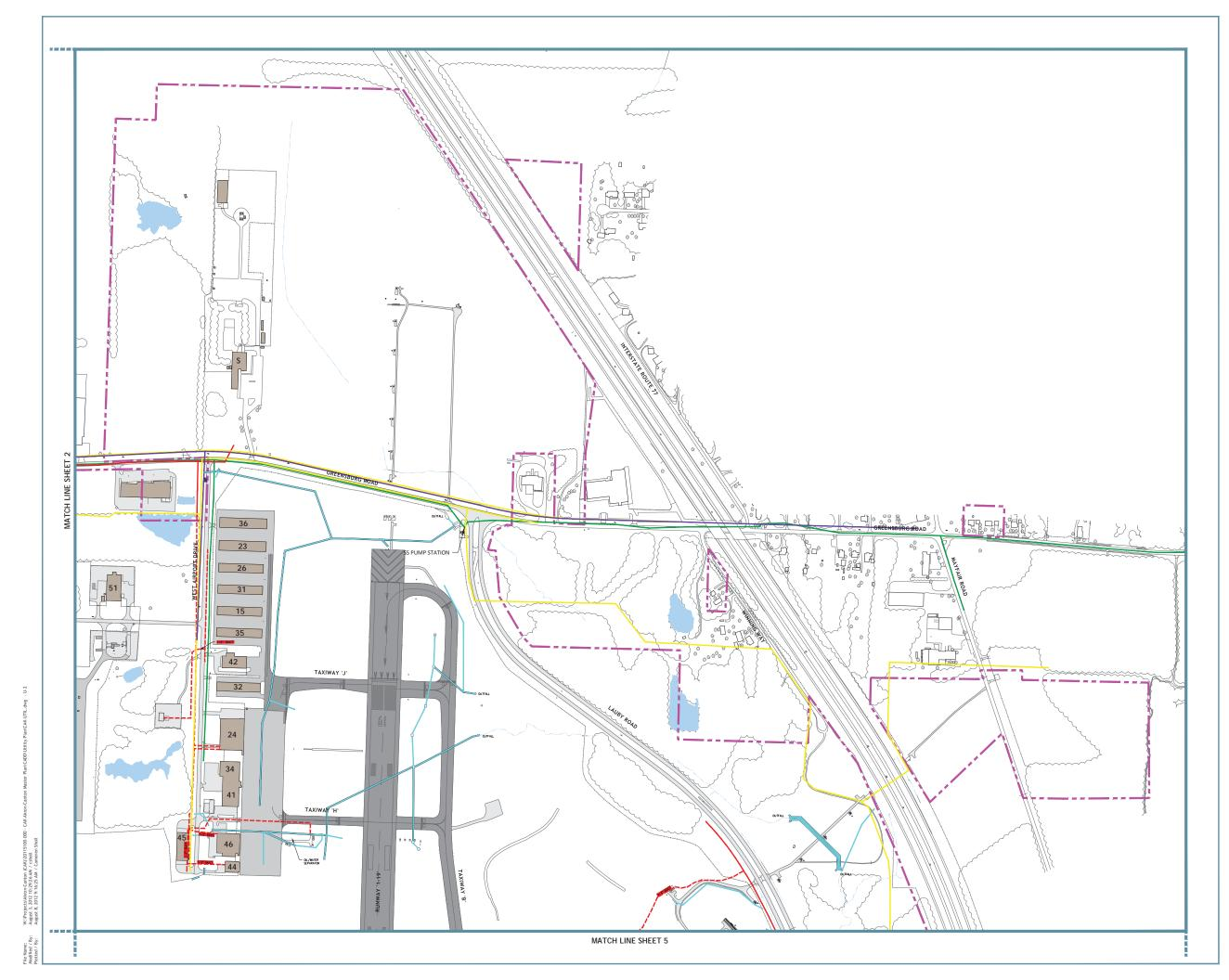
Utility Layout U1


_

2 of 7

Sheet Number:

Sheet Title:

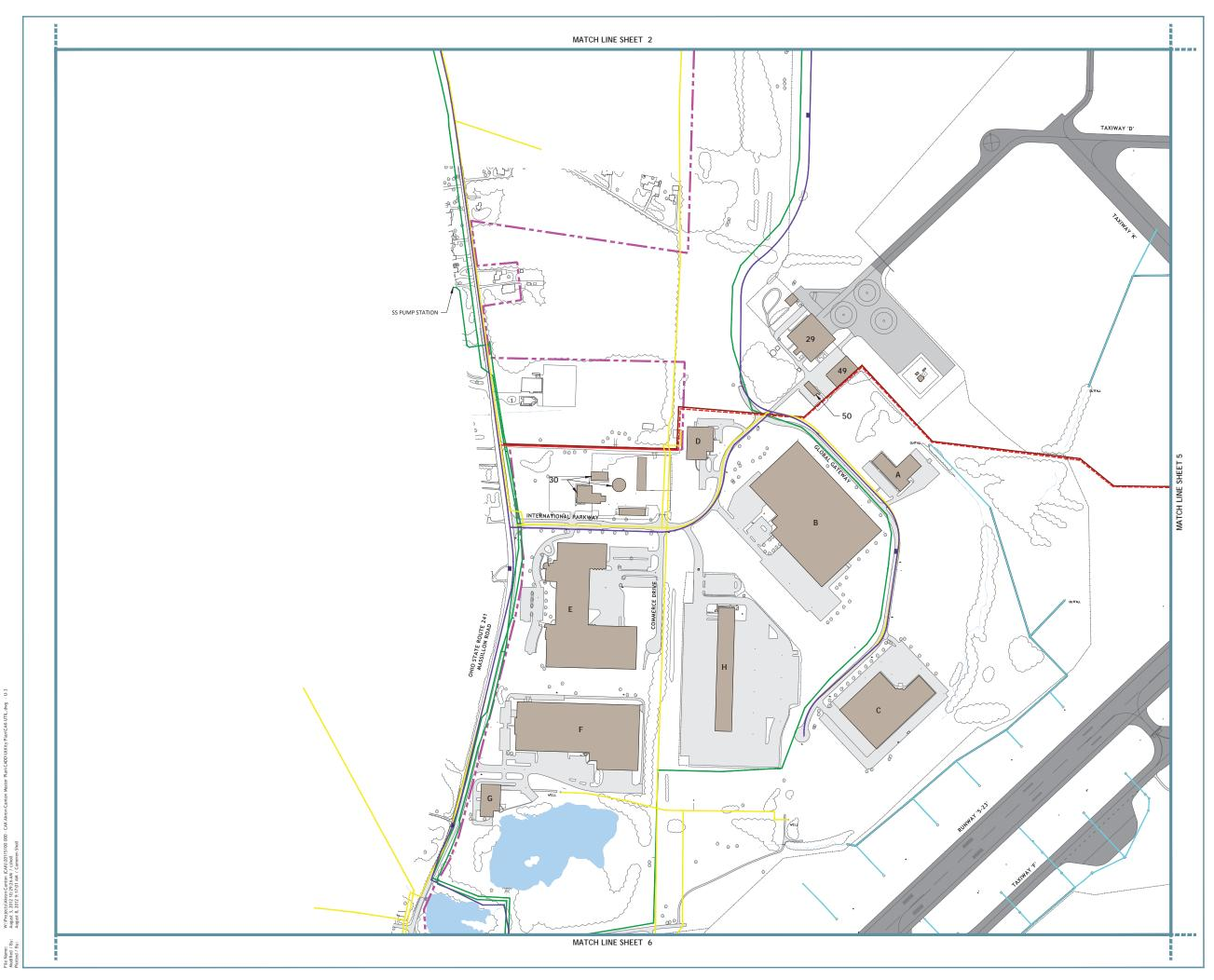




Utility Layout U2 3 of 7

Sheet Number:

Sheet Title:








4080 Lafayette Center Dr. / Suite 210/
Chantilly, VA 20151
PH 703.230.0300 // FX 703.230.0299
rwArmstrong.com

QA/QC by: Jackson Sargent

Managed by: Kevin Clarke

Date: July 2012





Legend

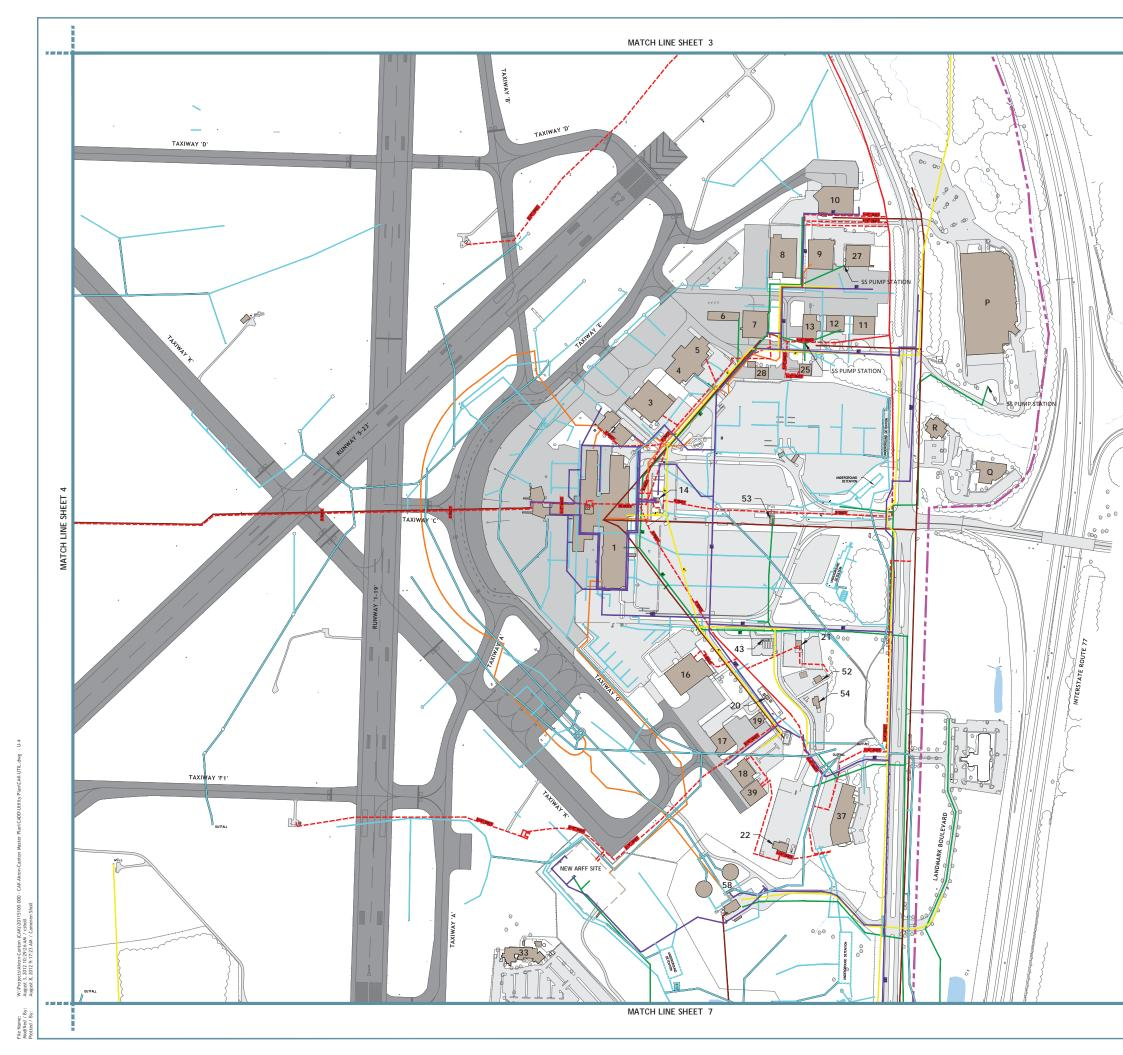
EXISTING POWER (ABOVE GROUND)
EXISTING POWER (UNDER GROUND)
EXISTING GAS
EXISTING COMMUNICATIONS (AIRPORT)
EXISTING COMMUNICATIONS (AT&T)
EXISTING SANITARY SEWER
EXISTING STORM SEWER (>24" Ø)
EXISTING STORM SEWER (<24" Ø)
EXISTING WATERLINE
EXISTING PROPERTY

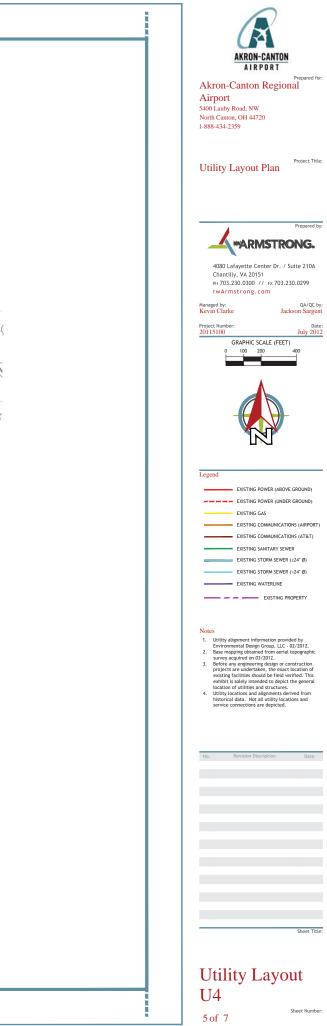
- tisting taches whibit is solely intended to depression ocation of utilities and structures. The locations and alignments derived from The locations and

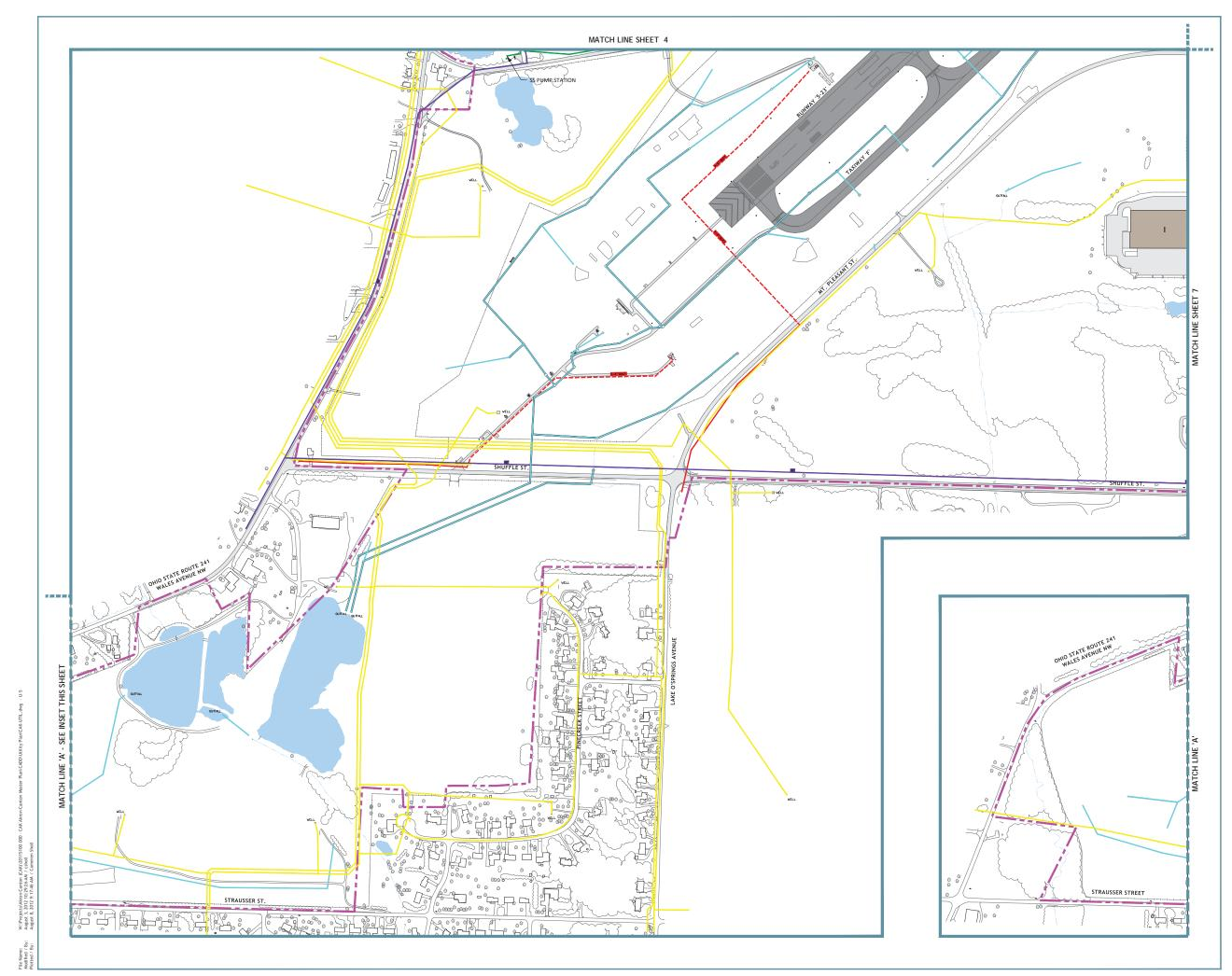



Utility Layout U3

4 of 7







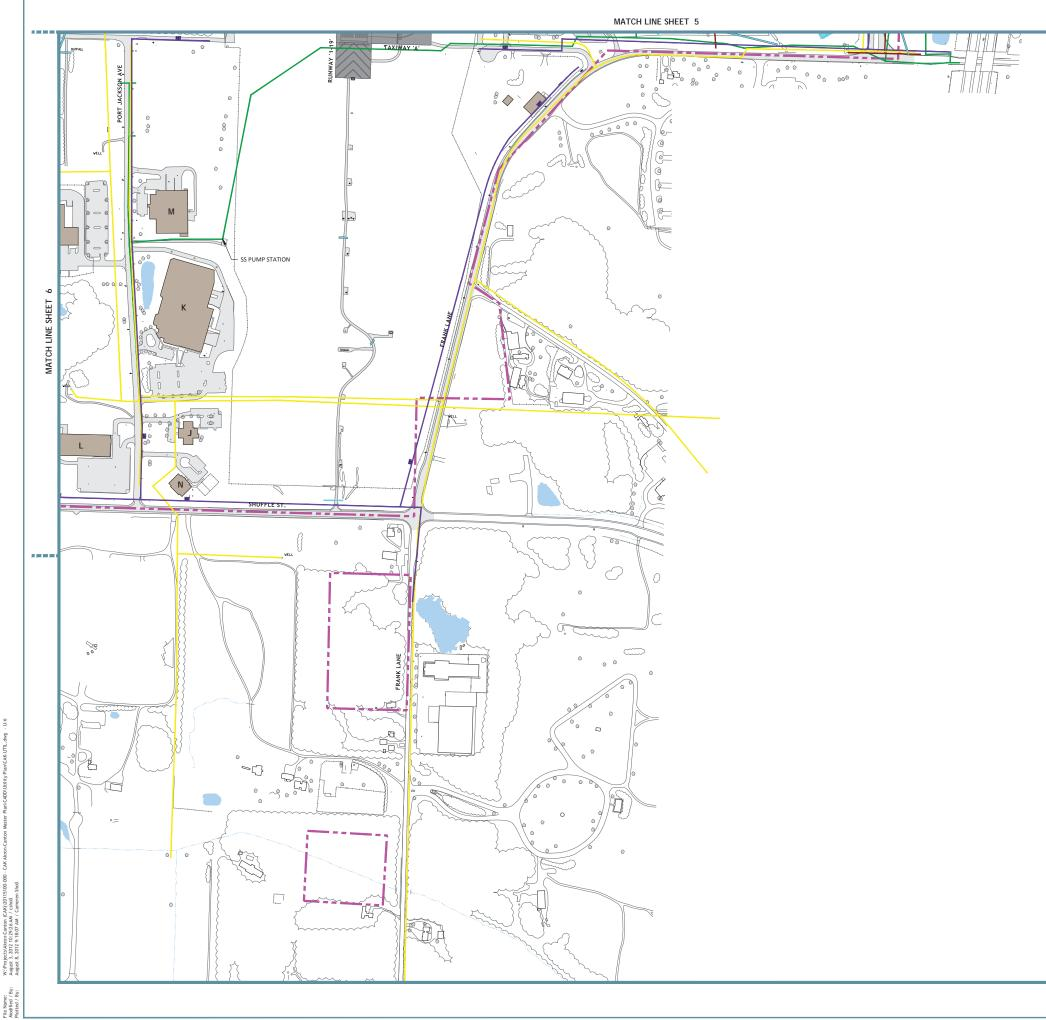


Utility Layout U5

6 of 7

Sheet Number

Sheet Title:



W:\Pro August August

